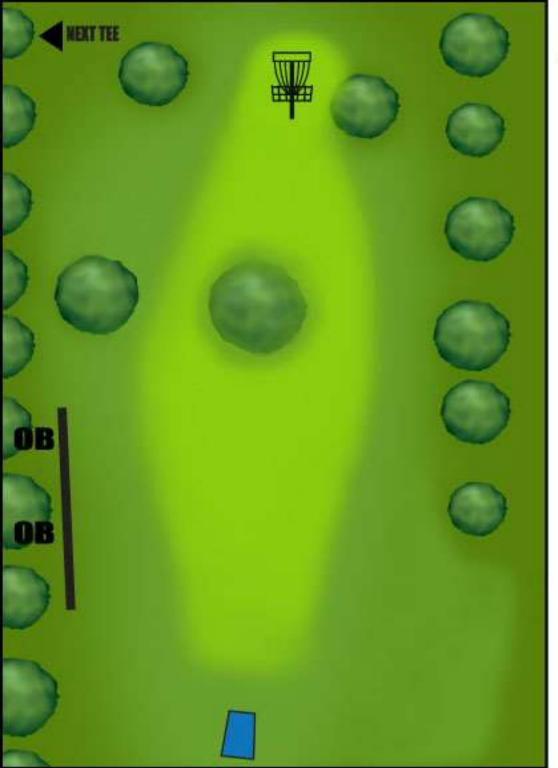


CADDIE BOOK





HOLE #1 PAR 4 638 ft. 194 m.

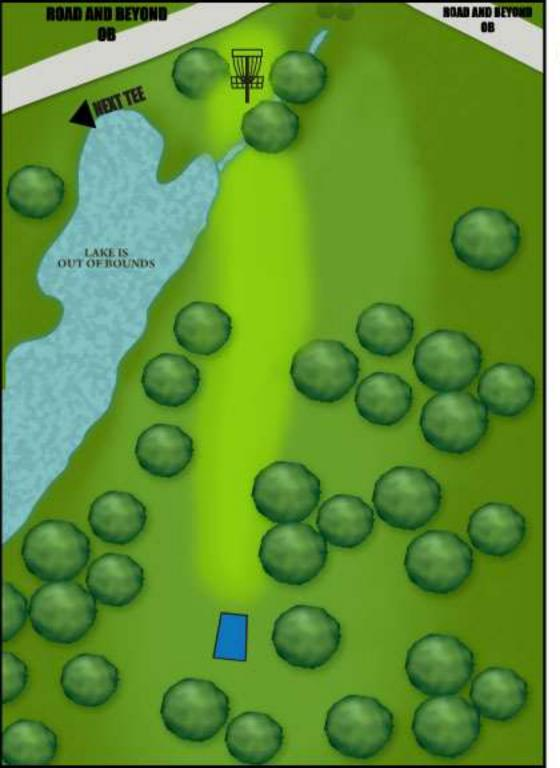






HOLE #2 PAR 4 509 ft. 157 m.

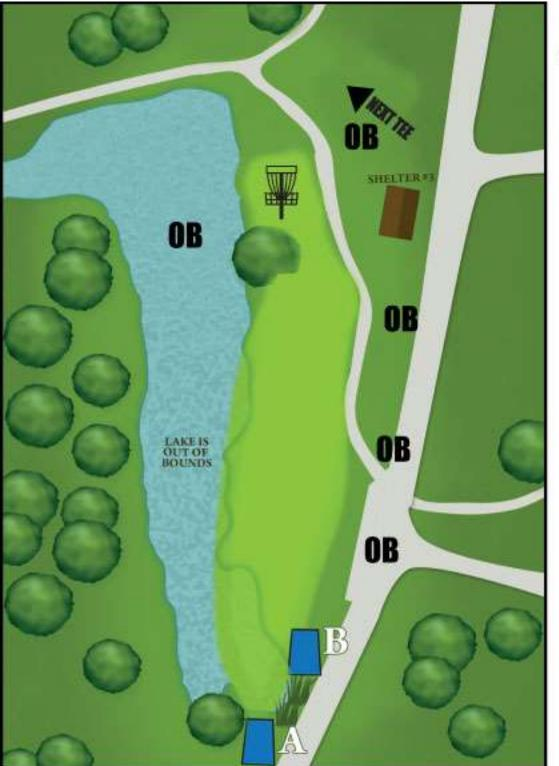
* OB * Left side Creek and beyond Lake





HOLE #3 PAR 3 407 ft. 124 m.

* OB * Road and beyond Lake





HOLE #4 PAR 4 504 ft. 153 m.

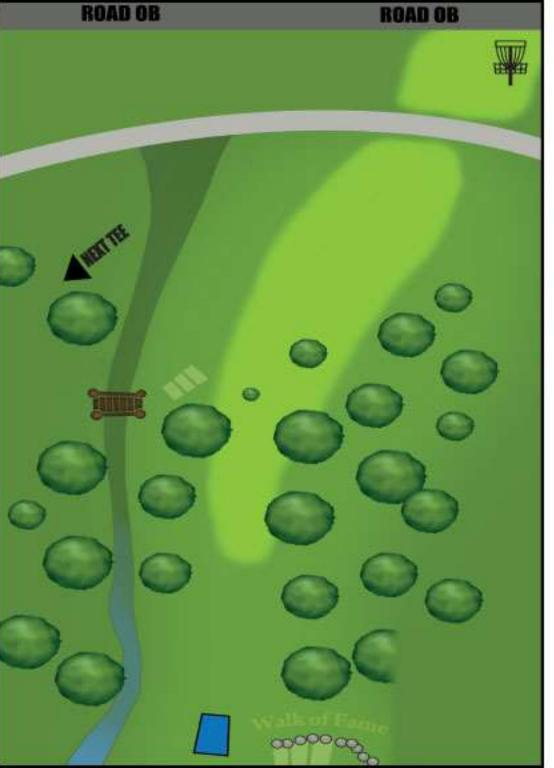
* OB * Path and beyond Road and beyond Lake





HOLE #5 PAR 4 5555 ft. 168 m.

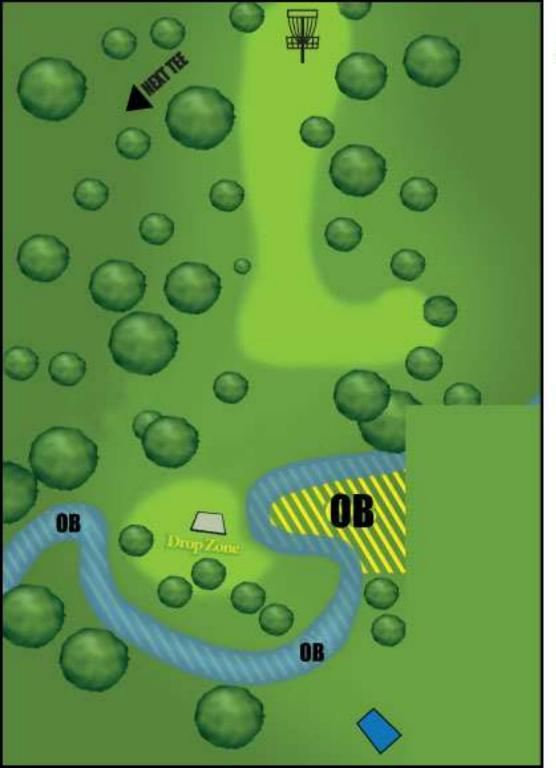
* OB * Creek Beyond Creek Left Mando Tree on Right





HOLE #6 PAR 3 437 ft. 133 m.

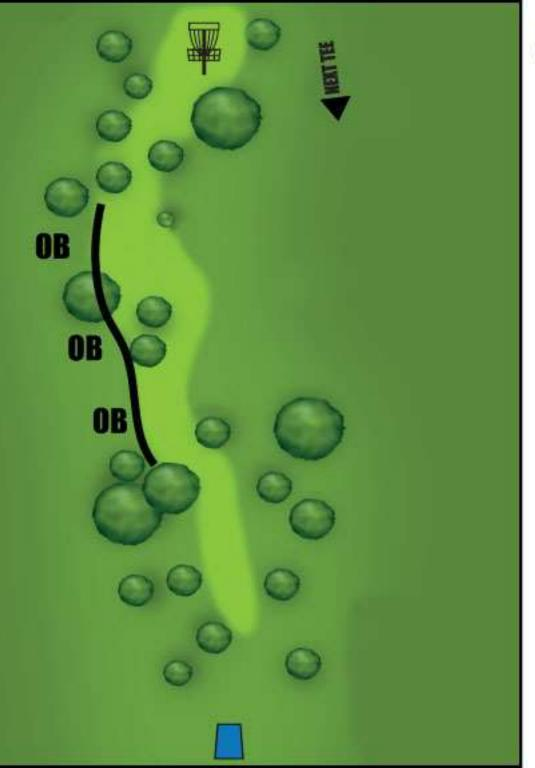






HOLE #7 PAR 4 484 ft. 147 m.

* OB * Creek Peninsula Right OB OFF TEE (only) GO TO DROP ZONE





HOLE #8 PAR 4 576 ft. 175 m.

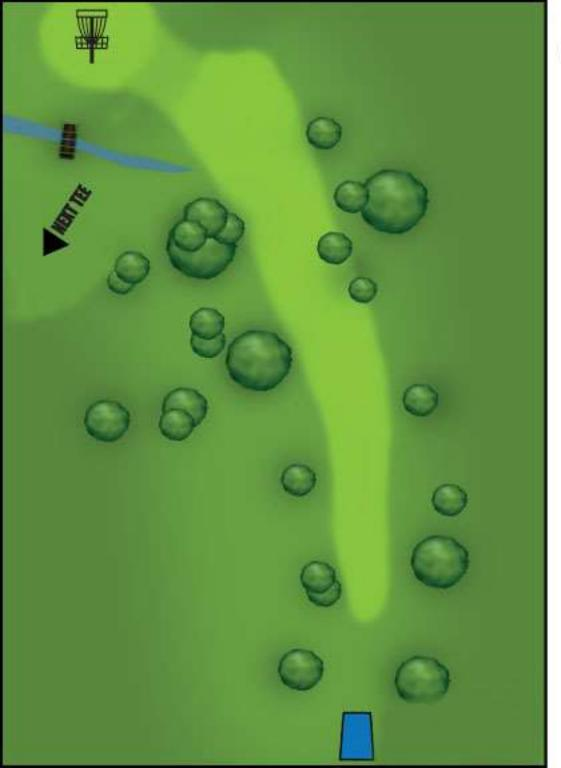






HOLE #9 PAR 3 258 ft. 78 m.







HOLE #10 PAR 3 368 ft. 112 m.

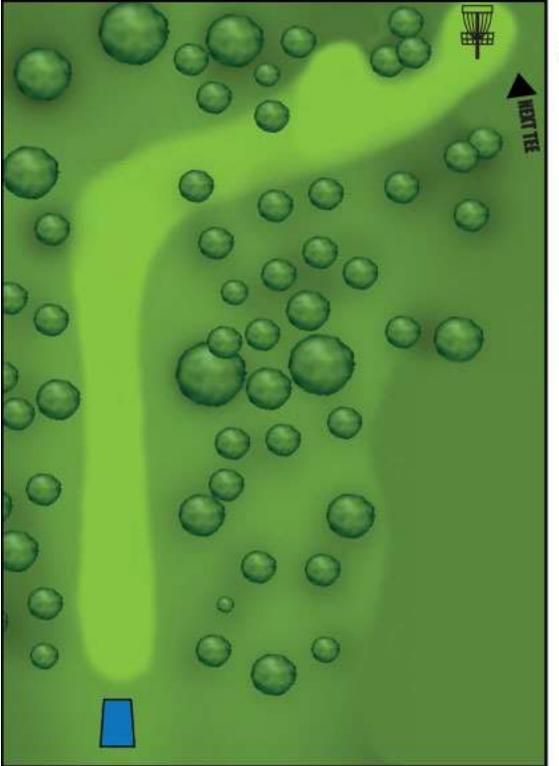






HOLE #11 PAR 3 192 ft. 58 m.

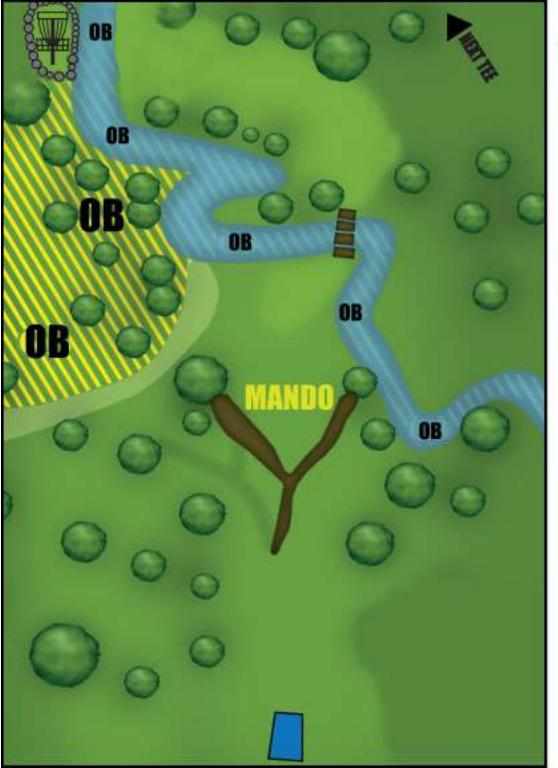






HOLE #12 PAR 4 644 ft. 196 m.








HOLE #13 PAR 3 472 ft. 143 m.

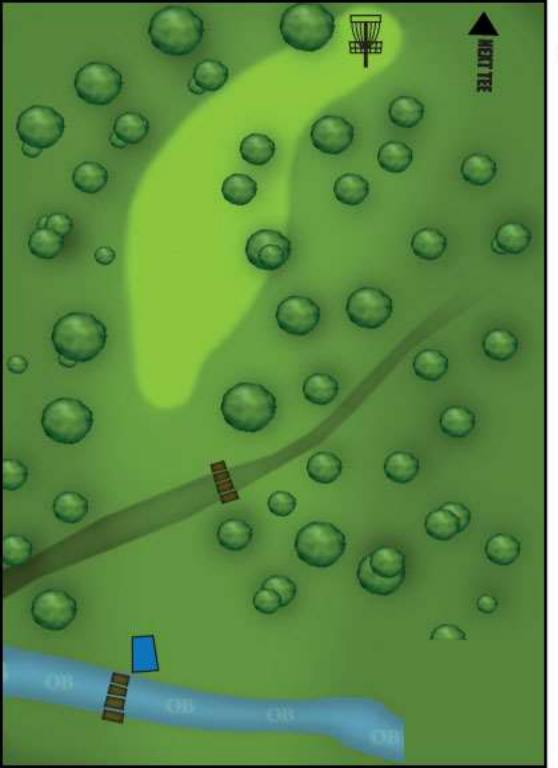
* OB * Creek Left Side DOUBLE MANDO





HOLE #14 PAR 4 556 ft. 169 m.

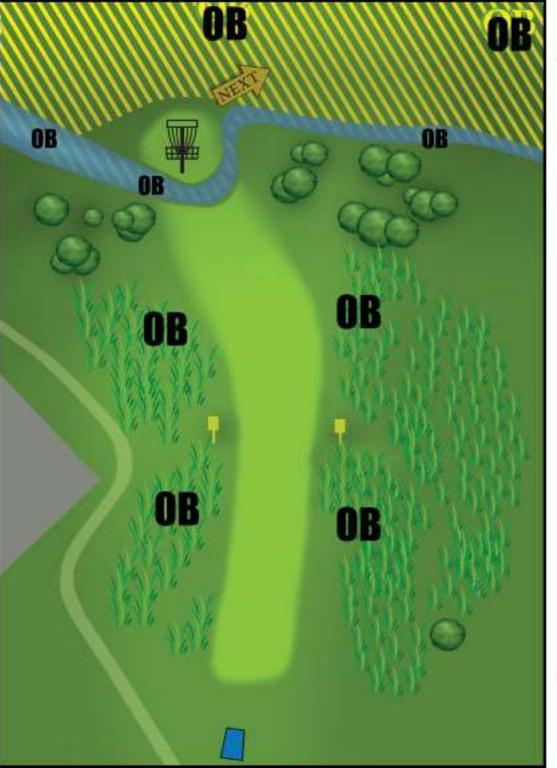
* OB * Creek Left Side DOUBLE MANDO





HOLE #15 PAR 4 487 ft. 148 m.







HOLE #16 PAR 5 969 ft. 294 m.


* OB * Right and Left of Fairway Creek Behind Green



HOLE #17 PAR 3 418 ft. 127 m.

* OB * Creek Left Side of Creek (Shown on map)







HOLE #18 PAR 4 650 ft. 197 m.

